REGISTRATION





WELCOME Public Meeting #2

October 9, 2024

WILMINGTON-PEOTONE PLANNING AND ENVIRONMENTAL LINKAGES (PEL) STUDY

J

WILMINGTON PEOTÓNI



WELCOME Public Meeting #2

October 16, 2024

WILMINGTON-PEOTONE PLANNING AND ENVIRONMENTAL LINKAGES (PEL) STUDY

J

WILMINGTON PEOTONE



Location Map









Public Engagement Summary



PUBLIC SURVEY RESULTS

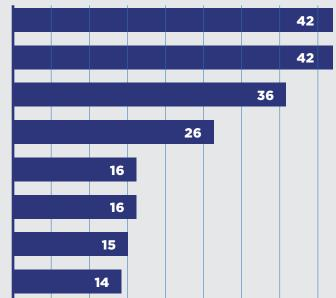
Provide input regarding your experience while traveling River Road/ Wilmington-Peotone Road between Interstate 55 and Drecksler Road.

THE MAJORITY 80% **OF RESPONSES**

indicated that there are concerns about this corridor and improvements are needed now.

Safety concerns identified along the corridor at **Public Meeting #1**

Speeding **Frequent Passing in Non-Passing Zones** Limited Vision due to Rolling Hills / Topography **Slow Moving Farm Equipment** Broken Down Vehicles Adjacent to the Roadway Other (please specify) **Emergency Responders Adjacent to the Roadway Snow Embankments**







Intersection **Safetv**



Increase in **Truck Traffic**



Speeding



Alternate roadway alignments



Typical section



Farmland access



Drainage concerns





Project Purpose and Need

PURPOSE



Improve safety



Enhance mobility for all users through providing an efficient east-west connection



Support current and future travel demand throughout the corridor

NEED



Address deficiencies in the existing roadway and multimodal infrastructure



Accommodate growth in local and regional traffic to improve mobility throughout the county



Evaluation Criteria

ALTERNATIVES EVALUATION PROCESS

ক্ষ

Multimodal

Potential

Alternatives were evaluated based on the project's Purpose and Need Statement. This information details the evaluation categories that will be used to determine the Preferred Alternative.

Constructability

EV





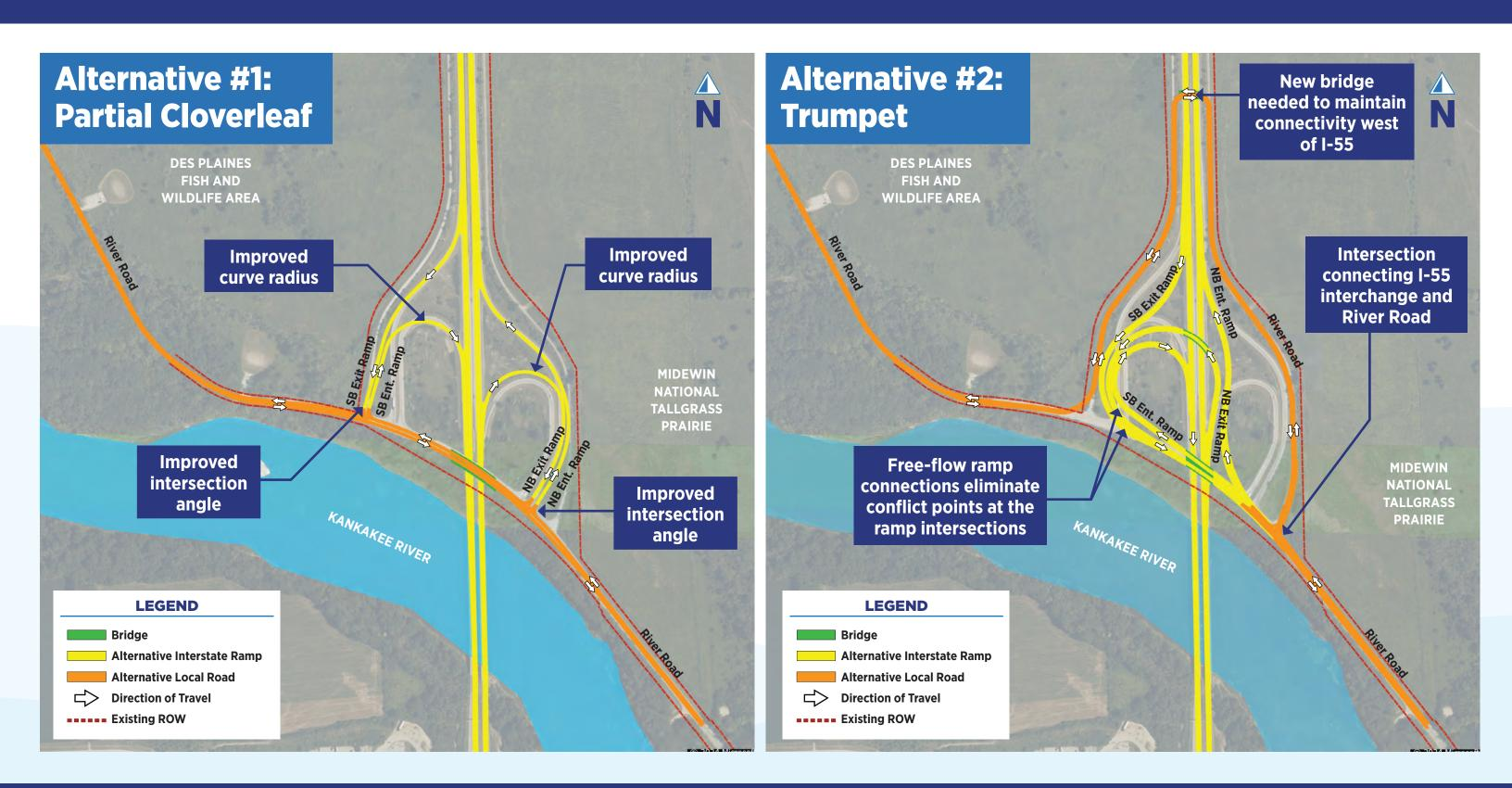






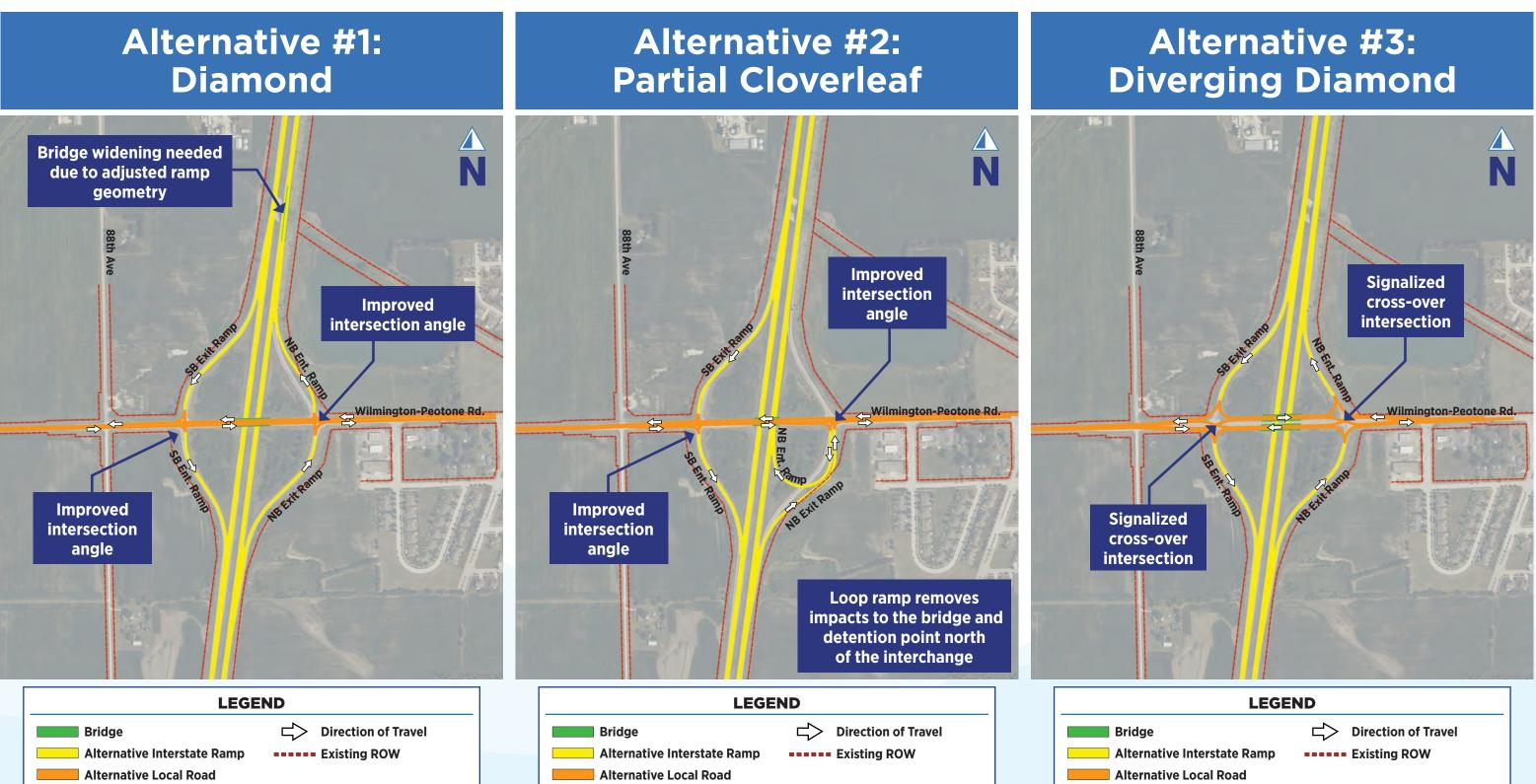


I-55 Interchange: Alternatives





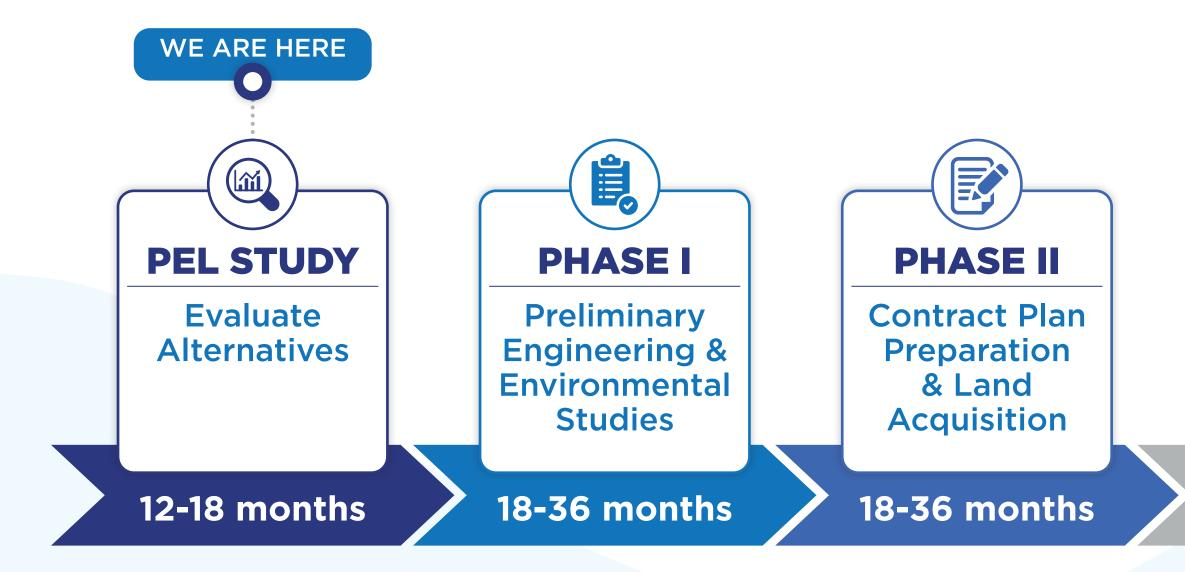
I-57 Interchange: Alternatives







Project Development Process







Project Construction

18-24 months



PEL Study





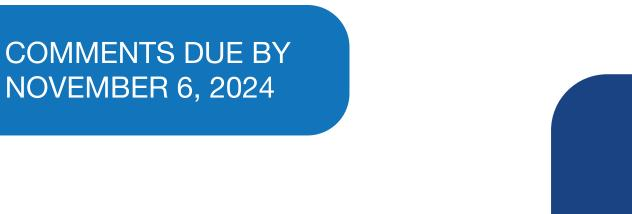


Finalize

Anticipated Study Completion



Comments and Survey





WEBSITE www.wilmingtonpeotonestudy.com





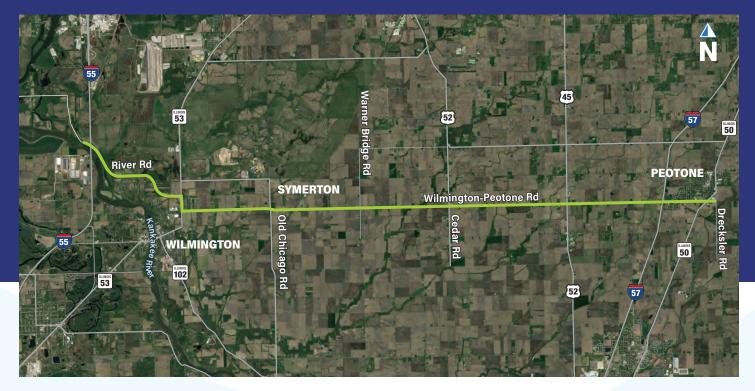






PUBLIC MEETING #2

Thank you for joining us for the Wilmington-Peotone PEL Study Public Meeting #2. The Will County Division of Transportation (WCDOT) is performing a Planning and Environmental Linkages (PEL) study over approximately 22 miles along Wilmington-Peotone Road between Interstate 55 and Drecksler Road.



Based on your feedback and the data collection presented at Public Meeting #1 held in December of 2023, the Purpose and Need statement has been developed which will be used to identify the alternative that best meets the unique needs of the Wilmington-Peotone corridor. The Purpose and Need of the Wilmington-Peotone PEL study is:

Purpose



Marcove safety

- C Enhance mobility for all users through providing an efficient east-west connection
- Support current and future travel demand throughout the corridor

Need



- Address deficiencies in the existing roadway and multi modal infrastructure
- Accommodate growth in local and regional traffic to improve mobility throughout the county



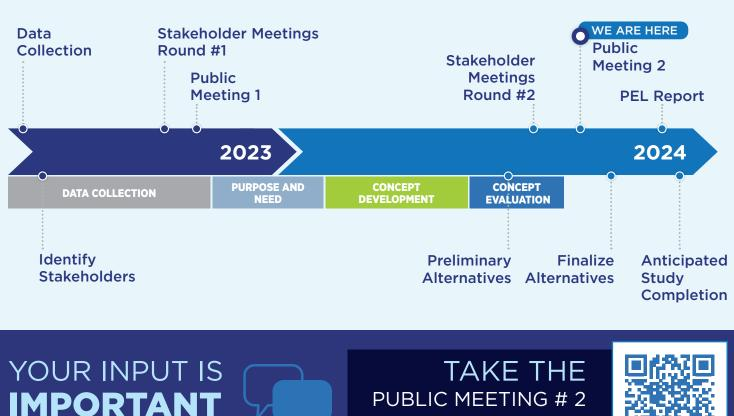
Alternative Evaluation

Using the Purpose and Need statement as a guide, Concept Alternatives have been developed showing potential improvements to address the concerns along the corridor. Improvements are broken up in to three categories:

- **SEGMENT IMPROVEMENTS:** Longitudinal improvements along the corridor to the typical sections, alignment, and/or profile
- **INTERSECTION IMPROVEMENTS:** Spot improvements at intersections to improve safety and operations.
- **INTERCHANGE IMPROVEMENTS:** Alternative to address the deficiencies at the existing I-55 and I-57 interchanges.



ACCESS PUBLIC MEETING EXHIBITS showing the concept alternatives here



We want to hear from you!

WILMINGTON PEOTON

If you have questions regarding this project, please contact **Christina Kupkowski** by phone at (815) 727-8476 or email at ckupkowski@willcountyillinois.com

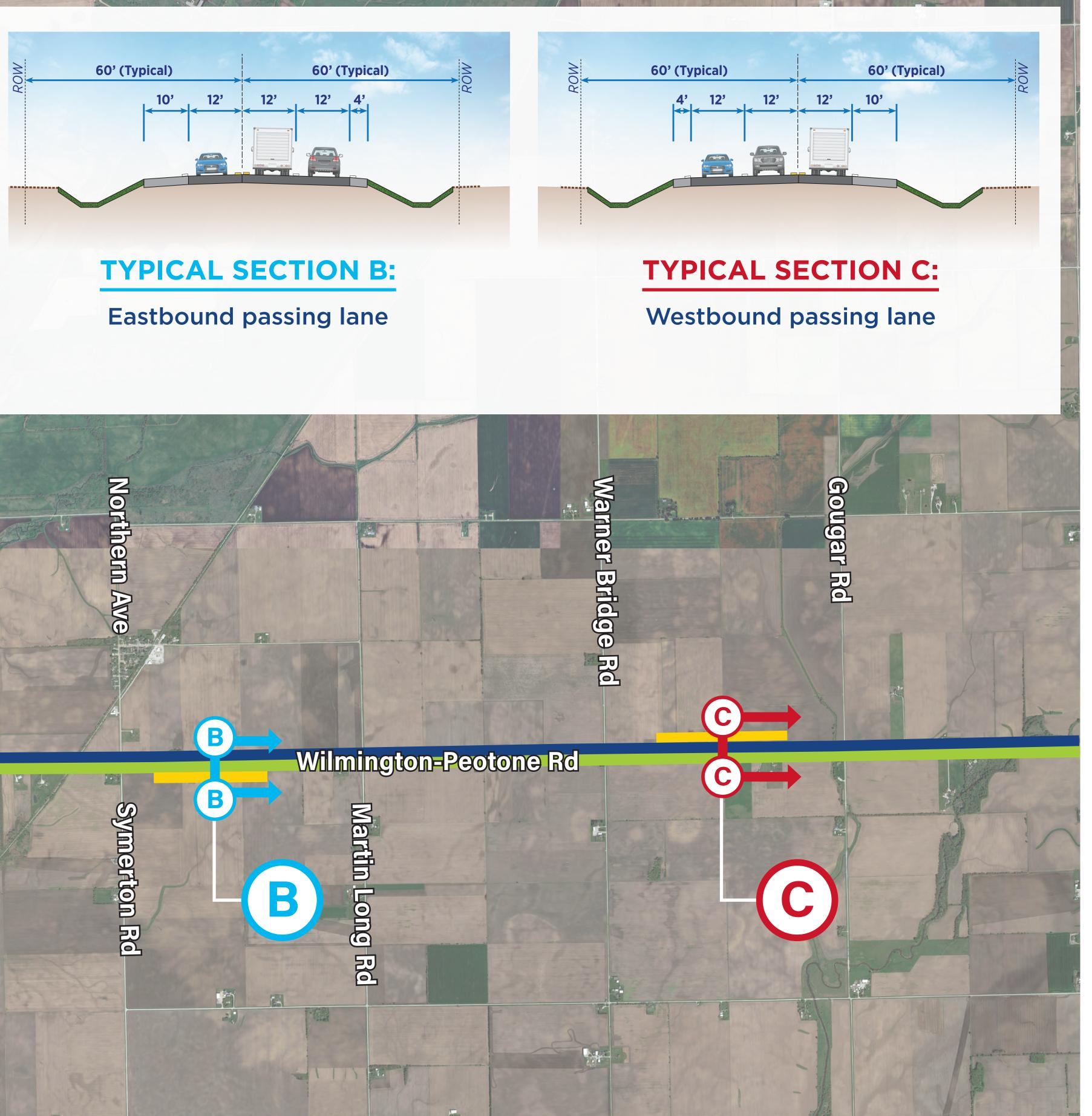
Project Schedule

SURVEY

CONCEPTUAL EXHIBIT: SEGMENTS



	60' (Typical)				ROW
12'	12'	10'	▶		RC
	0000				
			12' 12' 10'	12' 12' 10'	12' 12' 10'







CONCEPTUAL EXHIBIT: SEGMENTS



Wilmington-Peotone Rd

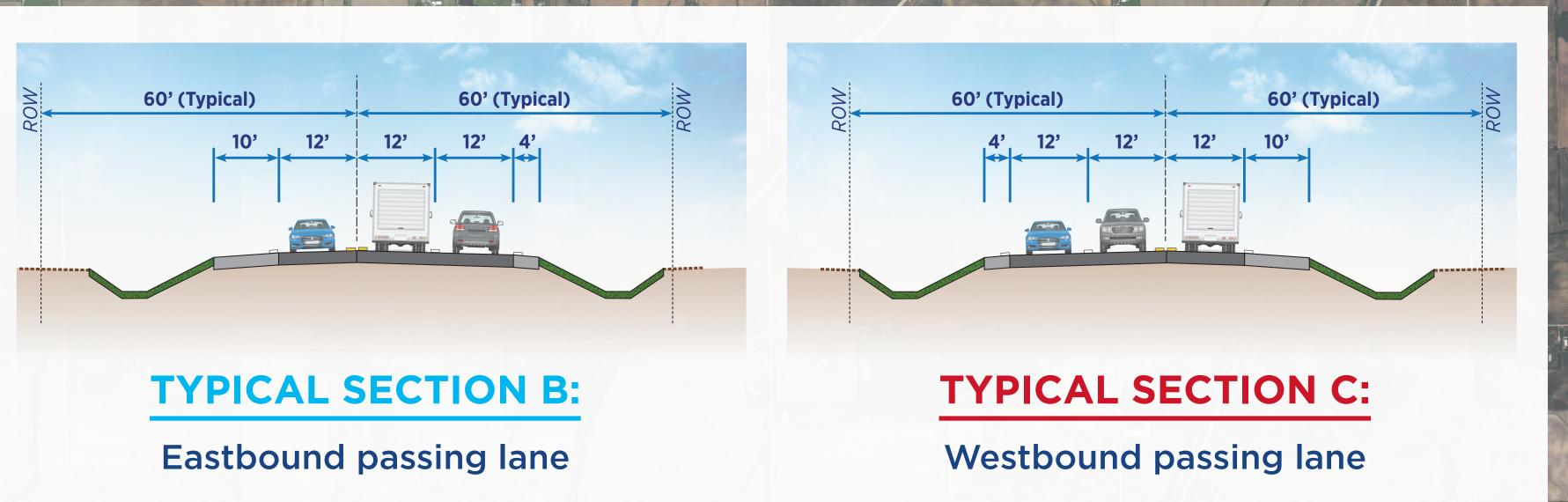
LEGEND

COU

ugar Rd

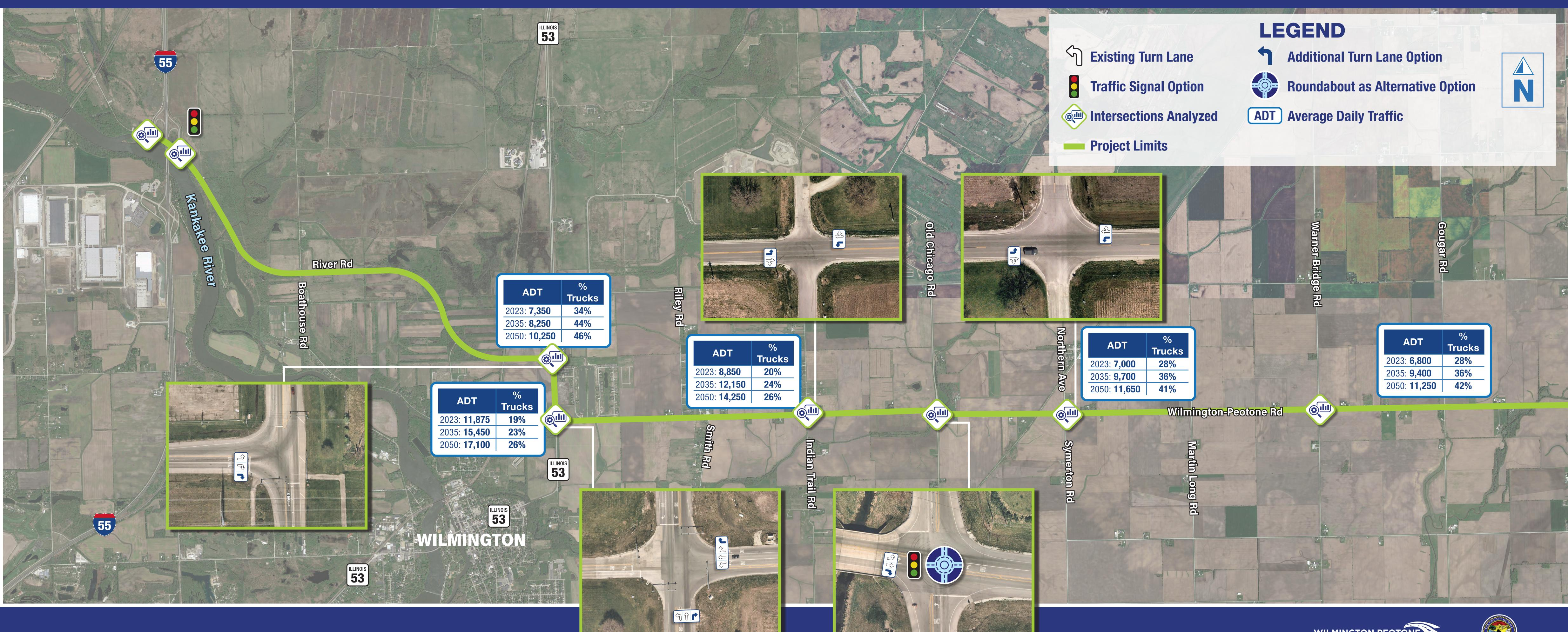
Wilmington-Peotone PEL Study Corridor **Corridor Realignment** (Typical Section A) Bridge **Standard Cross Section** (Typical Section A) **Passing lane** (Typical Section B & C) Profile Improvement IIIIIIIIIII Railroad Grade Separation









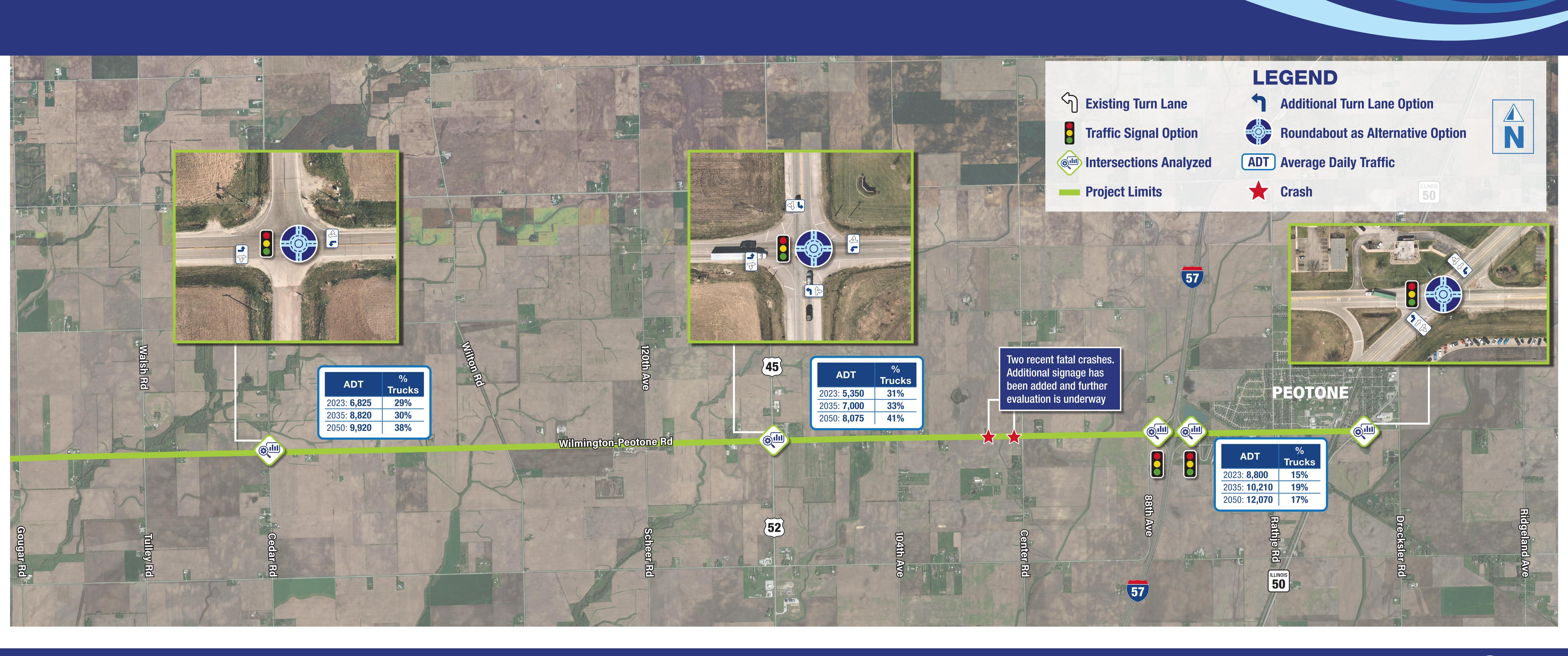














WILMINGTON PEOTONE